Brian Varrella, PE, CFM

Chair, CASFM

Colorado Assoc. of Stormwater and Floodplain Managers

970-342-1536

casfm @casfm.org



@CasfmOrg
@COriverdude







Today's Agenda

- Colorado Disaster
 History & Challenges
- Drop Everything & Do This NOW



Colorado Disaster
History &
Challenges



Photo: Lucas Mouttet, 2013.



Colorado Disaster History & Challenges WILDFIRES, 2010-2013:



Colorado Disaster History & Challenges WILDFIRES, 2010-2013:





Colorado Disaster History & Challenges



Colorado Disaster History & Challenges FLOODING, 2013:

A Costly Disaster

- 10 fatalities
- > 2,000 sq. miles affected
- \$3⁺ billion in damage
 - Gov. Hickenlooper's Office (2014)
- 20,000 homes damaged or destroyed
 - The Denver Post (2014)





Colorado Disaster History & Challenges FLOODING, 2013:



Colorado Disaster History & Challenges

FLOODING, 2013:

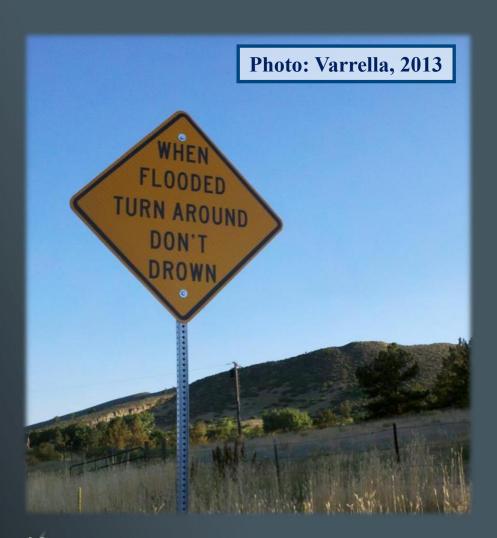
3" gas lines

Broken sanitary sewer

Fish Creek (open sewer)

Exposed utilities, open sewage, and roadway damage on Fish Creek in Estes Park (Varrella 2013)





Drop Everything &

Do This NOW



Drop Everything & Do This NOW

1. MAKE A FRIEND (or friends):

- Know your neighbors & colleagues
 - They want to help
- Mutual Aid Agreements
 - Get 'em NOW
 - Allows neighbors to help
 - Aid \$\$\$ flows easier
- Get involved outside your office
 - CASFM, CML, Flood TAP, etc.
 - Friends = resources & support





1. Make A Friend (or Friends)

Collaborate as neighbors (like Watershed Coallitions)

- One watershed, many resources, many solutions
- Private <u>stakeholders</u> + <u>govt. agencies</u> + <u>special districts</u>








1. Make A Friend (or Friends)

Mutual interests & goals = greatest asset



Drop Everything & Do This NOW

2. GET A PLAN:

- Flood warning systems save lives
- Master Plan for all hazards
 - Erosion, fire, flood, acts of terrorism, pandemic
 - Preserve floodplains, use buyouts, use freeboard
- Use the Incident Command System (ICS)
- Know your assets & liabilities
- Set up a digital data platform
 - It's at your fingertips
 - It's at others' fingertips



Flood Warning Systems Save Lives:





Master Plan for All Hazards

- FIRMs don't show all flood hazards
- Erosion ignores boundaries
- Setbacks save lives



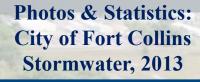
Photo: Terry Martin, ICON Engineering, 2013

Master Plan for All Hazards

Preserve open spaces for flooding

Freeboard prevents damage

Dry building entrance



Parks in **Natural Total** 100-year 66% of the **Open Space** Floodplain 100-year Areas in 100-year **Floodplain** 100-year **Preserved Inside City** floodplain is preserved as (acres) Floodplain (acres) Limits **Open Space** (acres) (acres) 55 924 979 1,485

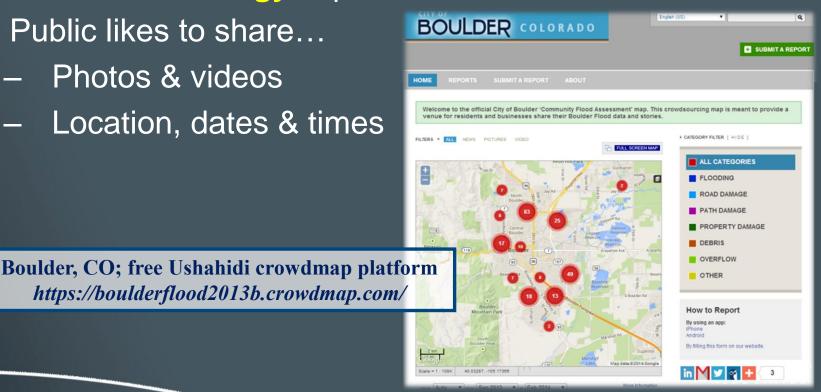
High water mark



Set Up a Digital Platform

Leverage free technology to save time & resources

- Special websites can be set up now
- Mobile technology captures real-time info
- Public likes to share...
 - Photos & videos
 - Location, dates & times



Drop Everything & Do This NOW

3. PRACTICE:

- Drill, drill, DRILL
 - Apply the plan before disaster...
 - so you know it cold
- Talk it up
 - Use all media available
 - Get an audience today
- Update your plans annually
- MAKE IT A PRIORITY

The safety of the people shall be the highest law.

Photo: Varrella, 2014



3. Practice

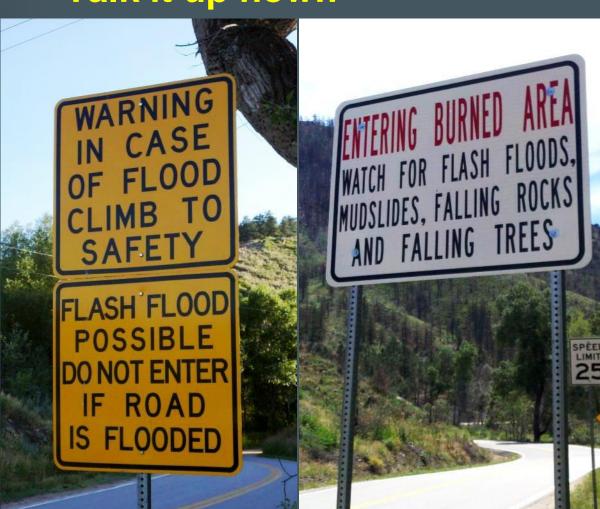
Drill your staff in peacetime

- Fake it before the disaster (simulation)
- Learn <u>how</u> to apply your plan



3. Practice

Talk it up now!!





3. Practice

Find your audience when all is quiet

- If they don't look for you, they won't hear you
- Use social media. Seriously... use it!!



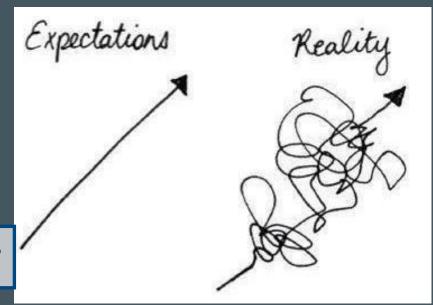


Like Page

Drop Everything & Do This NOW

4. TAKE COMMAND of YOUR DISASTER:

- Locals = this is your mess to clean up
 - Feds & State will support...
 - But, the work of recovering is yours
- Stick to the plan during the disaster
- Record all decisions
 - Keep your records simple
 - Critical during FEMA staff changes



Doodle by Jessica Hagy, @JessicaHagy, 2014

Drop Everything & Do This NOW 5. COLLECT DATA & UPDATE PLANS:

- Collect high water marks for historic records
 - Will help guide future decisions
- Prepare a after-action reports (and be honest)
- Update Master Plans with knowledge gained

'I should have made nothing if I had not made mistakes'

CHURCHILL



5. Collect Data; Update Plans

High Water Marks

- Can be used for interim decision-making
- Will be used later to update hazard maps





Photos: Varrella, 2013

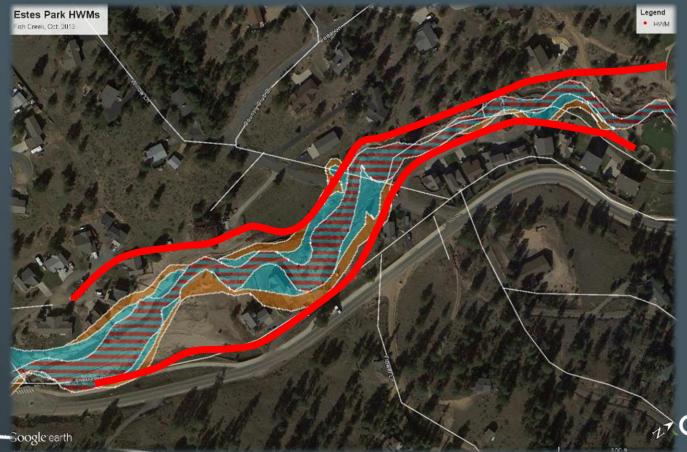


5. Collect Data; Update Plans

Interim Decision-Making

26

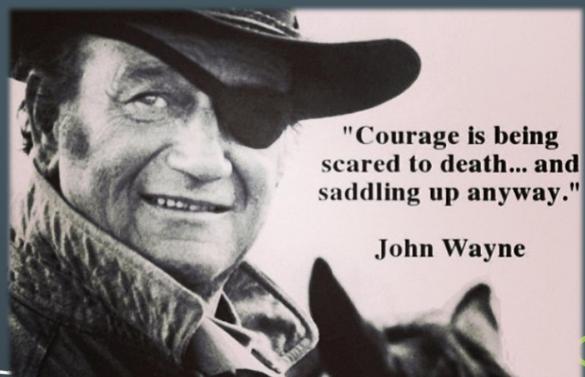
- Moratorium on permits; wait, think, then move
- HWMs = best available data until Master Plans updated



Drop Everything & Do This NOW

6. DON'T GIVE UP:

- Do the right thing, and don't look back
 - Public health, safety & welfare are in your hands
 - Fear no fallout; paralysis kills





Drop Everything & Do This NOW TIME FOR REVIEW:

- 1. Make a Friend(s)
 - 2. Get a Plan
 - 3. Practice
 - 4. Take Command
- 5. Collect Data; Update Plan
 - 6. Don't Give Up



Preventing Flood Disasters from Becoming Disastrous



Thanks for Listening

Questions?

Brian Varrella, P.E., CFM

casfm@casfm.org 970-342-1536

http://www.linkedin.com/in/brianvarrella/



@COriverdude
@CasfmOrg

