Local Government


collaborative efforts lessons learned best practices





Multiple Goals

Scenic **Business Ecosystems** Wildlife Recreation **Smart Growth Air & Water Quality**





Local Government Denver Mountain Parks City of Boulder Jefferson County

Front Range Mountain Backdrop/Foreground

Colorado Open Space Alliance




Jefferson County Open Space

Attributable Shares

Conservation Trust Funds

SOS Bond Funds





Jefferson County Open Space

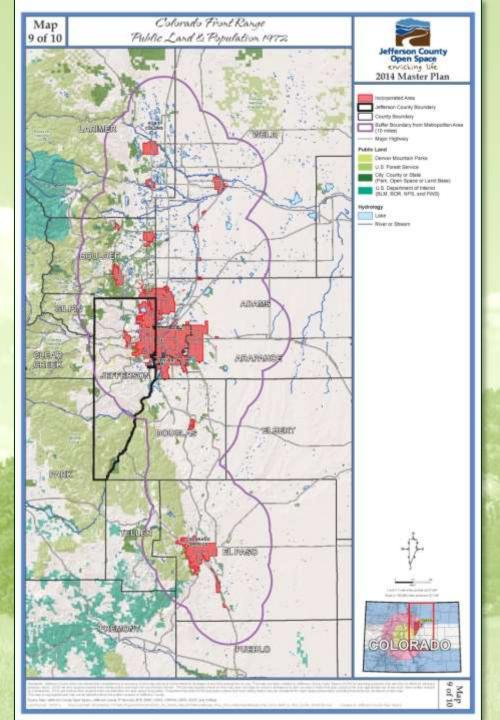
Districts

Cities

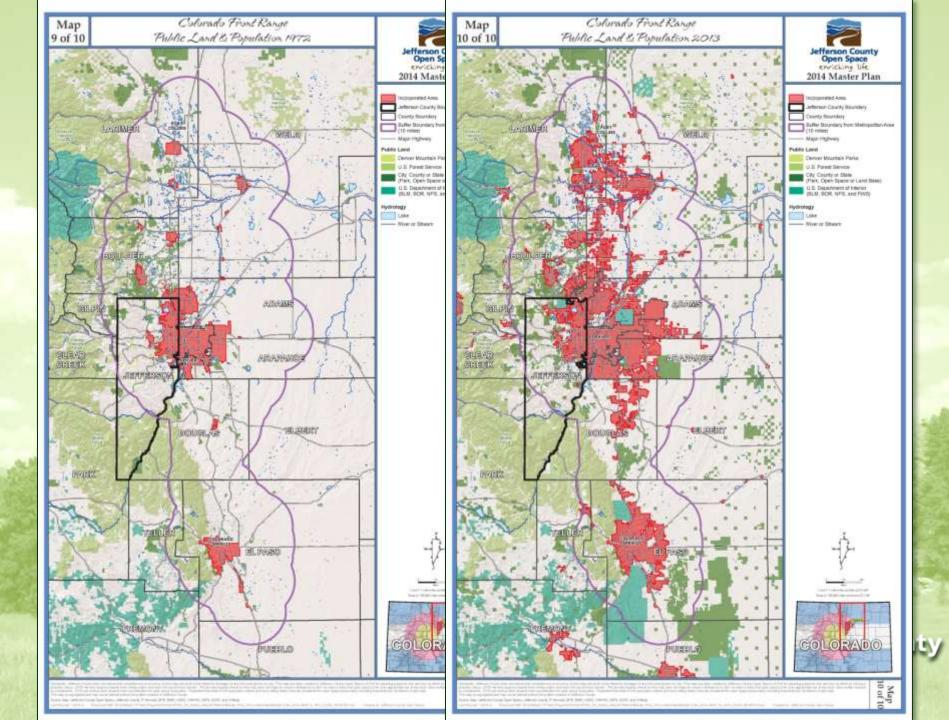
Arvada Bow Mar Edgewater Golden Lakeside Lakewood Littleton Morrison Mountain View Westminster Wheat Ridge Apex P&R **Bowles Metro** Coal Creek Canyon P&R **Columbine Knolls Grove Rec Evergreen P&R** Foothills P&R **Ken Caryl Ranch Metro** Leawood Metro **Normandy Estates Metro Pleasant View Metro Prospect P&R** South Suburban P&R



Jefferson County Open Space enriching life



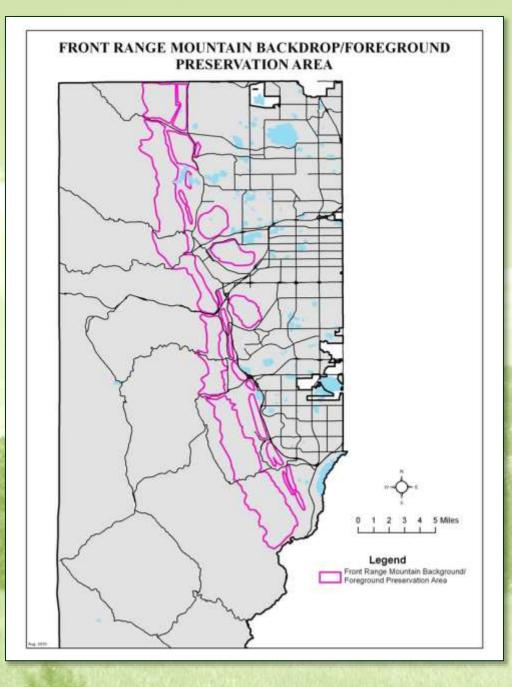




Five County Front Range Mountain Backdrop/Foreground Study

> GOCO Support Larimer Boulder Jefferson Douglas El Paso

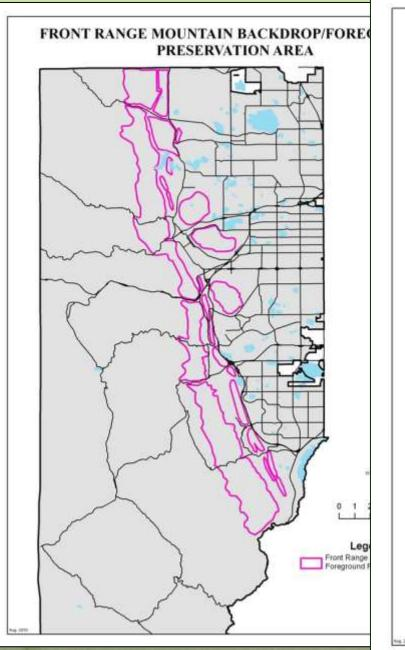


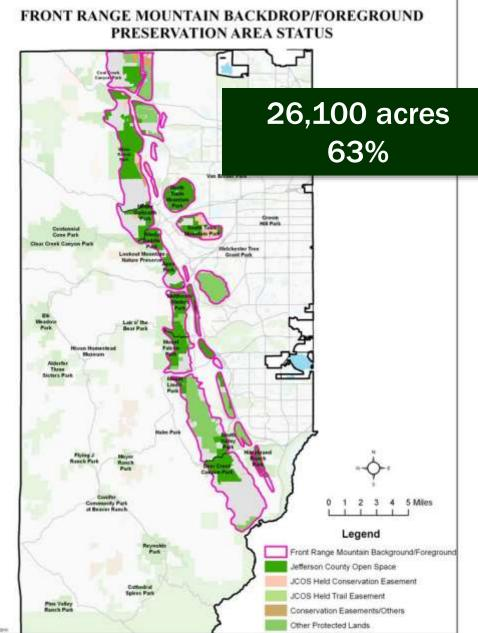


Total Acres targeted for preservation in Jefferson County: 41,572



Jefferson County Open Space enriching life







Rocky Flats – Section 16

Department of the Interior State of Colorado City of Boulder Boulder County Jefferson County Open Space

Trails: Westminster, Arvada, Ditch Companies

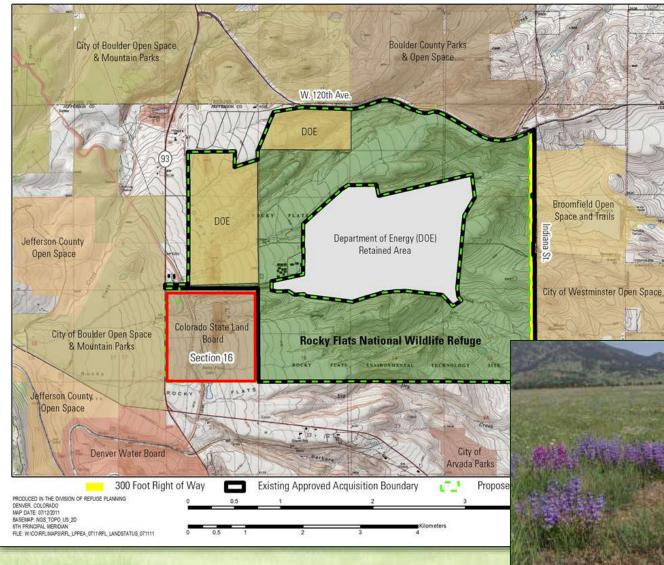




U.S. Fish & Wildlife Service Rocky Flats National Wildlife Refuge

Boulder and Jefferson Counties, Colorado

Connectivity of Rocky Flats With Existing Open Space





Best Practices and Lessons Learned

Vision – broad, options equate to opportunity Resources – creativity, flexibility, inclusion Realities – professional services, acquisition, development, management Persistence – keep at it

